



THE KINGFISHER INFORMATION SERVICE

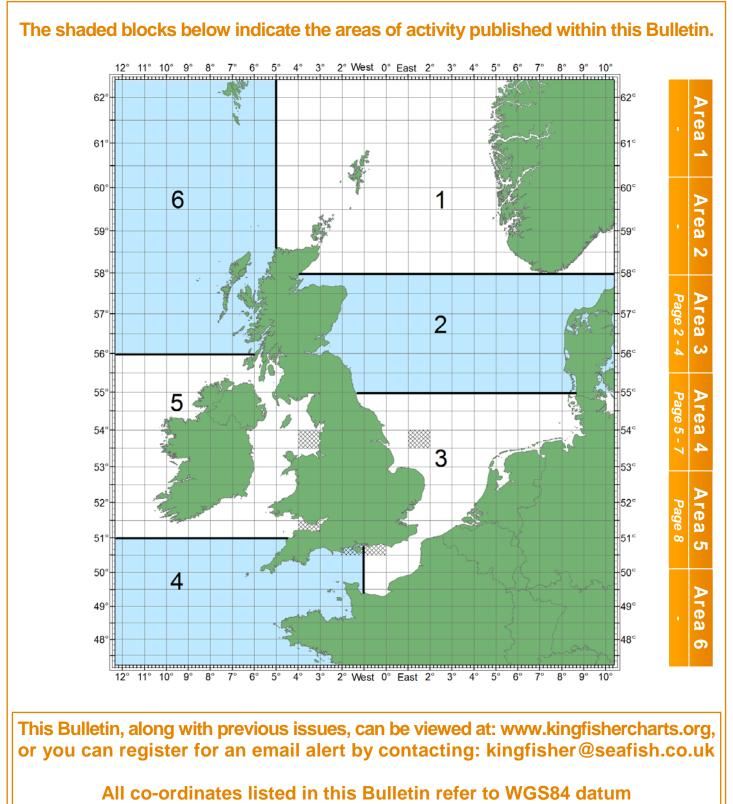
Offshore Marine Aggregates

13 March 2014 | Issue 06

ssential materials istainable solutions

bmapa

mpa



1 of 8



Kingfisher Fortnightly Bulletin



THE KINGFISHER INFORMATION SERVICE

Offshore Marine Aggregates

13 March 2014 | Issue 06

Area 3

Notice to Fishermen

First Published: 13 March 2014 | Latest Update: 13 March 2014

East Coast Dredging/Fisheries Liaison - Issues Update Q1 2014

As a result of discussions at previous East Coast Dredging/Fisheries Liaison Committee meetings, a decision was taken to trial some alternative arrangements from June 2012 onwards.

These would see a single annual liaison committee meeting taking place during the summer (June/July), with the traditional winter meeting replaced by a written Issues Update which would be circulated electronically. The production of the Issues Update and its circulation would be coordinated by the British Marine Aggregate Producers Association.

The thinking behind this change was that the lines of communication and contacts were now sufficiently well developed to allow any site specific liaison issues to be addressed on a bi-lateral basis. As a consequence, the committee had evolved towards a platform to report updated general information against standing agenda items. Rather than holding a winter meeting for this purpose, it was agreed that these updates could potentially be achieved equally well via a written report.

Following discussions at the liaison committee meeting which took place on the 27th June 2013, it was agreed to continue with this approach. The second of these Issues Updates is therefore now available via the links below, together with a separate document provided by MMO which provide an update on the status of all marine aggregate licences and applications in the Eastern region.

The usefulness and effectiveness of this approach will be reviewed at the next formal meeting of the liaison committee, which will be arranged to take place at a suitable East coast venue in June/July 2014. Details of the venue and timing will be circulated 8 weeks prior to the meeting date.

The marine aggregate industry are committed to maintaining the levels of liaison and engagement with the commercial fishing sector. Therefore if any issues arise outside of the established liaison committee meeting cycle that are unable to be resolved through bi-lateral discussions, there is the option to arrange issue-specific meetings to address these.

Equally, if there are any comments on the information provided in the Issues Review, or suggestions for other information that could usefully be included, these should be sent to <u>bmapa@mineralproducts.org</u> so they can be considered at the summer liaison meeting.

East Coast Dredging/Fisheries Liaison - Issues Update Q1 2014

East Coast Licensed Area Summary Tables Q1 2014

For further information on these charts can be obtained by contacting: <u>bmapa@mineralproducts.org</u>

First Published: 26 February 2014 | Latest Update: 26 February 2014

Regional Active Dredge Area Charts – Issue 23 now available

Regional Active Dredge Area (RADA) charts are routinely produced by the British Marine Aggregate Producers Association (BMAPA) and The Crown Estate on a bi-annual basis (charts are dated 31st January and 31st July) to show where dredging operations are currently permitted within existing marine aggregate production licences.

Areas where dredging is permitted are monitored through the approved Electronic Monitoring System (EMS) that is required to be installed on every marine aggregate dredger operating in UK waters.

Issue 23 of these charts (dated 31st January 2014) is now available to be downloaded from http://www.bmapa.org/issues/other_sea_users.php

The need for working areas within production licences can be defined through existing licence conditions or through individual marine aggregate operators' voluntary management arrangements. Any changes in area or zone from the previous issue (dated 31st July 2013) will be highlighted in red.

For further information on these charts can be obtained by contacting: <u>bmapa@mineralproducts.org</u>

2 of 8



Kingfisher Fortnightly Bulletin



THE KINGFISHER INFORMATION SERVICE

Offshore Marine Aggregates

13 March 2014 | Issue 06

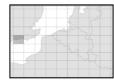
Area 3

Marine Licence

First Published: 13 March 2014 | Latest Updated: 13 March 2014

New Marine licence for Marine Aggregate Dredging

On behalf of Northwood Fareham Ltd and Volker Dredging Limited, this is to advise that a Marine Licence for marine aggregate dredging has recently been issued by the Marine Management Organisation (MMO) to allow continuation of dredging on Area 351.



It is anticipated that operations will commence on or after 1st April 2014 and both the northern and southern areas will be available simultaneously. The duration of the Licence is 15 years.

As required by the Fisheries Code of Practice, Masters of Dredging vessels will call up on VHF 16 when approaching the dredging area at a range of 10nm (approximately 1 hour before operations are to commence) and will provide an estimated time of arrival on the area and position of operation. A VHF working channel will be established between the dredger and fishing vessel(s) if required.

Marine Licence Boundary

Area 351 – N	lorthern Area	
	00° 56.168'W 00° 53.090'W	
50° 38.000'N	00° 53.084'W	
	00° 55.063'W 00° 56.168'W	

Area 351 – Southern Area

50	30.000 IN	00	55.064 11	
50°	38.000'N	00°	55.063'W	
50°	37.722'N	00°	54.466'W	
50°	37.503'N	00°	55.126'W	
50°	37.059'N	00°	55.613'W	
50°	36.830'N	00°	56.206'W	
50°	36.830'N	00°	54.252'W	
50°	35.481'N	00°	53.487'W	
50°	37.481'N	00°	53.084'W	
50°	38.000'N	00°	53.084'W	

For further information, please contact: lan Taylor, Northwood Fareham Ltd, Tel: 01489 885933 email: <u>iantaylor@boskalis.co.uk</u> Will Drake, Volker Dredging Ltd, Tel: 01227 829000 email: <u>will.drake@brett.co.uk</u>

3 of 8



Kingfisher Fortnightly Bulletin



THE KINGFISHER INFORMATION SERVICE

Offshore Marine Aggregates

13 March 2014 | Issue 06

tainable solutio

bmapa


Area 3

Marine Licence

First Published: 13 February 2014 | Latest Updated: 13 February 2014

New Marine licence for Marine Aggregate Dredging

On behalf of Hanson Aggregates Marine Limited this notice is to advise that a Marine Licence for trial cargos for marine aggregate dredging has recently been issued by the Marine Management Organisation (MMO) for a new area (Area 492, Sole Pit).



It is anticipated that operations will commence on or after 18th February 2014 and the trial cargos will be completed before 13th April 2014.

As required by the Fisheries Code of Practice, Masters of Dredging vessels will call up on VHF Channel 16 when approaching the dredging area at a range of 10 nm (approximately 1 hour before operations are to commence) and will provide an estimated time of arrival on the area and position of operation. A VHF working channel will be established between the dredger and fishing vessel(s) if required.

Marine Licence Boundary

	01° 30.412'E
	01° 29.326'E
53° 31.146'N	01° 31.524'E
53° 31.160'N	01° 34.069'E
53° 36.031'N	01° 33.345'E
53° 36.295'N	01° 32.072'E
53° 35.946'N	01° 30.412'E

For further information, please contact: Louise Mann, Hanson Aggregates Marine Ltd, Tel: 023 8082 8256 email: Louise.mann@hanson.biz

4 of 8



Kingfisher Fortnightly Bulletin



THE KINGFISHER INFORMATION SERVICE

Offshore Marine Aggregates

13 March 2014 | Issue 06

Area 4

Marine Licence

First Published: 05 December 2013 | Latest Updated: 05 December 2013

New Marine licence for Marine Aggregate Dredging

On behalf of CEMEX UK Marine Limited, this is to advise that a Marine Licence for marine aggregate dredging has recently been issued by the Marine Management Organisation (MMO) to allow continuation of dredging on Area 137.

It is anticipated that operations will commence on or after 1st January 2014 and the duration of the Licence is 15 years.



As required by the Fisheries Code of Practice, Masters of Dredging vessels will call up on VHF 16 when approaching the dredging area at a range of 10nm (approximately 1 hour before operations are to commence) and will provide an estimated time of arrival on the area and position of operation. A VHF working channel will be established between the dredger and fishing vessel(s) if required.

Marine Licer	ice Boundary
50° 35.831'N	01° 35.085'W
50° 35.831'N	01° 29.728'W
50° 35.257'N	01° 30.033'W
50° 34.665'N	01° 32.588'W
50° 34.298'N	01° 35.086'W

Initial Active Dredge Zone
50° 35.328'N 01° 34.944'W
50° 35.412'N 01° 34.602'W
50° 35.478'N 01° 32.640'W
50° 35.646'N 01° 31.974'W
50° 35.766'N 01° 31.668'W
50° 35.544'N 01° 30.960'W
50° 35.526'N 01° 30.648'W
50° 35.274'N 01° 30.018'W
50° 35.208'N 01° 30.306'W
50° 35.050'N 01° 31.482'W
50° 34.500'N 01° 34.878'W
50° 34.680'N 01° 34.866'W

For further information, please contact: Joe Holcroft, CEMEX UK Ltd, Tel: 023 8072 0217 email: Joseph.holcroftj@cemex.com,

5 of 8



Kingfisher Fortnightly Bulletin



THE KINGFISHER INFORMATION SERVICE

Offshore Marine Aggregates

13 March 2014 | Issue 06

Area 4

Marine Licence

First Published: 05 December 2013 | Latest Updated: 11 December 2013

New Marine licence for Marine Aggregate Dredging

On behalf of CEMEX UK Marine Limited and Volker Dredging Limited, this is to advise that a Marine Licence for marine aggregate dredging has recently been issued by the Marine Management Organisation (MMO) to allow continuation of dredging on Area 340.



It is anticipated that operations will commence on or after 1st January 2014 and the duration of the Licence is 15 years.

As required by the Fisheries Code of Practice, Masters of Dredging vessels will call up on VHF 16 when approaching the dredging area at a range of 10nm (approximately 1 hour before operations are to commence) and will provide an estimated time of arrival on the area and position of operation. A VHF working channel will be established between the dredger and fishing vessel(s) if required.

Marine Licen	nce Boundary
50° 36.155'N 50° 36.478'N 50° 36.482'N 50° 36.007'N 50° 35.902'N 50° 34.032'N 50° 34.032'N 50° 36.155'N	01°04.238'W 01° 03.687'W 01° 00.784'W 01° 00.583'W 01° 00.106'W 01° 00.089'W 01° 01.389'W 01° 03.926'W 01° 04.238'W
Initial Active	Dredge Zone
50° 36.478'N 50° 36.482'N 50° 35.851'N 50° 35.849'N 50° 35.492'N 50° 35.492'N 50° 35.492'N 50° 35.839'N 50° 36.155'N 50° 36.478'N	01° 03.687'W 01° 00.784'W 01° 00.669'W 01° 00.106'W 01° 00.104'W 01° 02.822'W 01° 02.807'W 01° 04.009'W 01° 04.238'W 01° 03.687'W

For further information, please contact: Joe Holcroft, CEMEX UK Ltd, Tel: 023 8072 0217 email: <u>Joseph.holcroftj@cemex.com</u>, Will Drake, Volker Dredging Ltd, Tel: 01202 606353 email: <u>Will.Drake@brett.co.uk</u>

6 of 8



Kingfisher Fortnightly Bulletin



THE KINGFISHER INFORMATION SERVICE

Offshore Marine Aggregates

13 March 2014 | Issue 06

Area 4

Marine Licence

First Published: 11 February 2013 | Latest Updated: 11 February 2013

S.East of St. Catherine's Point – New Marine licence for Marine Aggregate Dredging

On behalf of CEMEX UK Marine Limited, this is to advise that a Marine Licence for marine aggregate dredging has recently been issued by the Marine Management Organisation (MMO) for a previously dredged area (Area 407, south east of St Catherine's Point).



It is anticipated that operations will commence on or after 14th March 2013 and the duration of the Licence is 15 years.

As required by the Fisheries Code of Practice, Masters of Dredging vessels will call up on VHF Channel 16 when approaching the dredging area at a range of 10 nm (approximately 1 hour before operations are to commence) and will provide an estimated time of arrival on the area and position of operation. A VHF working channel will be established between the dredger and fishing vessel(s) if required.

Marine Licenc	ce Boundary
50° 29.7322'N (50° 29.7321'N (50° 28.0325'N (50° 26.7325'N (01° 06.0879'W 01° 04.0880'W 01° 02.0882'W 01° 03.0883'W 01° 03.0881'W 01° 02.0883'W
50° 24.0327'N (50° 24.0329'N (01° 02.0883 W 01° 02.0884'W 01° 06.0876'W 01° 06.0879'W

Active Dredging Zone				
50° 26.0330'N				
50° 26.0330'N	01° 05.8380'W			
50° 27.0330'N	01° 05.8380'W			
50° 28.0330'N	01° 05.2210'W			
50° 28.0330'N	01° 04.1380'W			
50° 27.0330'N	01° 04.7710'W			
50° 26.0330'N	01° 04.7710'W			

For further information, please contact: Joe Holcroft, CEMEX UK Ltd, Tel: 023 8072 0217 email: Joseph.holcroftj@cemex.com,

7 of 8



Kingfisher Fortnightly Bulletin



THE KINGFISHER INFORMATION SERVICE

Offshore Marine Aggregates

13 March 2014 | Issue 06

Area 5

Survey Activity

First Published: 31 January 2013 | Latest Update: 31 January 2013

Dredging – Holm Sands Bristol Channel

On behalf of CEMEX UK Marine Limited, Hanson Aggregates Marine Limited and Tarmac Marine Dredging Limited, this is to advise that dredging operations will resume on marine aggregate extraction Area 377, 379, 381 - Holm Sands commencing on or after 1st February 2013 and subject to a Marine Licence (granted under the Marine and Coastal Access Act, 2009) being approved. The duration of the licence applied for is 15 months.

Company, Vessel & Call Sign	Area Covered	Area Covered	Site Investigation Areas	Start Timeframe & Duration	Area
Cemex UK Marine Ltd Hanson Aggregates Marine Limited Tarmac Marine Dredging Limited MPV Morven MBFQ6	51°21.1555'N 03°12.8389'W 51°21.1586'N 03°12.5344'W 51°21.2719'N 03°12.3833'W 51°21.6628'N 03°0.8207'W 51°21.6671'N 03°10.3838'W 51°21.9520'N 03°09.0146'W 51°22.0768'N 03°08.8755'W	51°22.2258'N 03°07.1515'W 51°21.9055'N 03°07.1437'W 51°21.4919'N 03°08.4513'W 51°21.3854'N 03°08.5857'W 51°21.1977'N 03°09.1591'W 51°20.9957'N 03°11.1084'W 51°20.7214'N 03°11.4026'W 51°20.4094'N 03°12.9607'W	377 379 381	01/02/2013 - 01/05/2014 For 15 Months	

For further information, please contact:

Graham Singleton, CEMEX UK Marine Ltd, Tel: 023 8072 01212 email: <u>Graham.singleton@cemex.com</u> Nigel Griffiths, Hanson Aggregates Marine Ltd, Tel: 023 8082 8257 email: <u>Nigel.griffiths@hanson.com</u> Andrew Bellamy, Tarmac Marine Dredging Ltd, Tel: 01243 817243, email: <u>Andrew.bellamy@tarmac.co.uk</u>

8 of 8