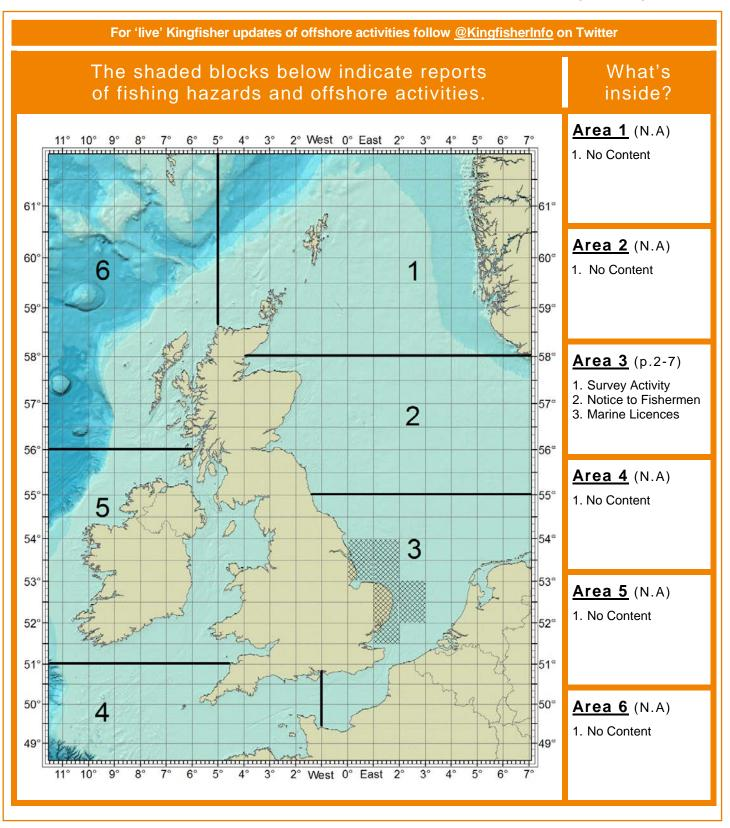






Offshore Marine Aggregates

29 January 2015 | Issue 03









Offshore Marine Aggregates

Area 3

29 January 2015 | Issue 03

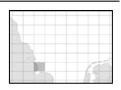
For 'live' Kingfisher updates of offshore activities follow <a>@KingfisherInfo on Twitter

Marine Licence

First Published: 5 January 2015 | Latest Update: 5 January 2015

New Marine Licence for Marine Aggregate Dredging – Area 515 Humber

On behalf of Westminster Gravels Limited this notice is to advise that a Marine Licence for marine aggregate dredging has recently been issued by the Marine Management Organisation (MMO) to allow the continuation of dredging within Area 515 (formerly Area 440 and 441/2).



It is anticipated that dredging under the new Marine Licence will commence on 1st January 2015.

As required by the Fisheries Code of Practice, Masters of dredging vessels will call up on VHF Channel 16 when approaching the dredging area at a range of 10nm (approximately 1 hour before operations are to commence) and will provide an estimated time of arrival on the area and position of operation. A VHF working channel will be established between the dredger and fishing vessel(s) if required.

Marine Licence Boundary

| Area 515 | /1 Humber | | Area 515/2 Humber | |
|--|--|--|---|---|
| 53°25.518'N 00°52.895'E 53°24.667'N 00°49.895'E 53°24.017'N 00°48.895'E 53°23.034'N 00°50.812'E | 53°22.989'N 01°01.618'E 53°24.517'N 00°56.247'E 53°24.517'N 00°54.395'E 53°24.517'N 00°52.895'E | 53°27.473'N 01°06.561'E 53°26.084'N 01°08.210'E 53°25.501'N 01°08.210'E 53°25.501'N 01°13.593'E 53°25.5018'N 01°13.594'E | 53°29.004'N 01°08.639'E 53°28.302'N 01°09.001'E 53°27.900'N 01°08.600'E 53°27.602'N 01°07.900'E 53°27.400'N 01°07.300'E | 53°28.954'N 01°05.570'E 53°28.834'N 01°04.943'E 53°27.473'N 01°06.561'E |

For further information, please contact: Ian Taylor, Tel 01489 885933, Email ian.taylor@boskalis.com

Notice To Fishermen

First Published: 14 August 2014 | Latest Update: 14 August 2014

Regional Active Dredge Area Charts – Issue 24 now available

Regional Active Dredge Area (RADA) charts are routinely produced by the British Marine Aggregate Producers Association (BMAPA) and The Crown Estate on a bi-annual basis (charts are dated 31st January and 31st July) to show where dredging operations are currently permitted within existing marine aggregate production licences.

Areas where dredging is permitted are monitored through the approved Electronic Monitoring System (EMS) that is required to be installed on every marine aggregate dredger operating in UK waters.

Issue 24 of these charts (dated 31st July 2014) is now available to be downloaded from http://www.bmapa.org/issues/other_sea_users.php

The need for working areas within production licences can be defined through existing licence conditions or through individual marine aggregate operators' voluntary management arrangements.

Any changes in area or zone from the previous issue (dated 31st January 2014) will be highlighted in red.

Hard copy laminated versions of these charts have been provided to local MMO offices for circulation to local fisheries interests, and hard copies can also be obtained by contacting bmapa@mineralproducts.org

For further information on these charts can be obtained by contacting: bmapa@mineralproducts.org







Offshore Marine Aggregates

Area 3

29 January 2015 | Issue 03

For 'live' Kingfisher updates of offshore activities follow @KingfisherInfo on Twitter

Marine Licence

First Published: 18 December 2014 | Latest Update: 18 December 2014

New Marine Licence for Marine Aggregate Dredging – Area 197

On behalf of Lafarge Tarmac Marine Ltd this notice is to advise that a Marine Licence for marine aggregate dredging has recently been issued by the Marine Management Organisation (MMO) to allow continuation of dredging within Area 197.



It is anticipated that dredging under the new Marine Licence will commence on 1st January 2015.

As required by the Fisheries Code of Practice, Masters of dredging vessels will call up on VHF Channel 16 when approaching the dredging area at a range of 10nm (approximately 1 hour before operations are to commence) and will provide an estimated time of arrival on the area and position of operation. A VHF working channel will be established between the dredger and fishing vessel(s) if required.

Marine Licence Boundary

| Area 197 | | | |
|--|---|--|--|
| 53° 25.633'N 00° 23.481'E 53° 22.800'N 00° 25.231'E 53° 23.750'N 00° 29.530'E 53° 25.971'N 00° 28.213'E | 53° 25.607'N 00° 26.459'E 53° 26.218'N 00° 26.065'E 53° 25.633'N 00° 23.481'E | | |

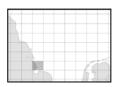
For further information, please contact: Simon Luckett, Tel: +44(0)1243817234 email: simon.luckett@lafargetamac.com

Marine Licence

First Published: 18 December 2014 | Latest Update: 18 December 2014

New Marine Licence for Marine Aggregate Dredging – Area 514

On behalf of CEMEX UK Marine Limited this notice is to advise that, a Marine Licence (L/2014/00399/1) for marine aggregate dredging has recently been issued by the Marine Management Organisation (MMO) to allow dredging on Area 514. The duration of the licence is 15 years.



Parts of Area 514 are dredged at present under Marine Licenses for Areas 102 and 105. Operations will continue under the new Marine Licence from 1st January 2015.

As required by the Fisheries Code of Practice, Masters of Dredging vessels will call up on VHF Channel 16 when approaching the dredging area at a range of 10 nm (approximately 1 hour before operations are to commence) and will provide an estimated time of arrival on the area and position of operation. A VHF working channel will be established between the dredger and fishing vessel(s) if required.

Marine Licence Boundary

| Area 514 | | | | |
|----------|--|--|--|--|
| | 0300'N 00° 20.6518'W | 53° 38.2260'N 00° 26.3212'W | 53° 36.9300'N 00° 32.2358'W | 53° 35.8155'N 00° 20.2970'W |
| | 0240'N 00° 20.7933'W | 53° 38.2320'N 00° 29.6380'W | 53° 36.5400'N 00° 30.9413'W | 53° 34.3160'N 00° 19.4965'W |
| | 8360'N 00° 20.9027'W | 53° 38.0040'N 00° 30.5566'W | 53° 36.9000'N 00° 30.4484'W | 53° 34.1156'N 00° 16.8975'W |
| | 7240'N 00° 23.1743'W 5140'N 00° 23.7474'W | 53° 37.6980'N 00° 31.1614'W 53° 37.6920'N 00° 31.5619'W | 53° 37.4520'N 00° 28.0697'W 53° 37.1280'N 00° 27.5001'W | 53° 35.8155'N 00° 16.8975'W 53° 38.0148'N 00° 19.8973'W |
| | 2570'N 00° 23.7474 W | 53° 37.9320'N 00° 31.3019 W | 53° 37.0657'N 00° 25.9320'W | 53° 38.7780'N 00° 20.0207'W |
| | 7162'N 00° 25.7105'W | 53° 38.3460'N 00° 34.4909'W | 53° 37.5828'N 00° 22.4960'W | 53° 39.0300'N 00° 20.6518'W |
| 53° 38.0 | 0700'N 00° 25.6210'W | 53° 37.4700'N 00° 36.8202'W | 53° 36.3825'N 00° 19.8970'W | |

For further information, please contact: Joe Holcroft, CEMEX UK Marine Ltd, Tel: 023 8072 0217 email: joseph.holcroftj@cemex.com







Offshore Marine Aggregates

Area 3

29 January 2015 | Issue 03

For 'live' Kingfisher updates of offshore activities follow <a>@KingfisherInfo on Twitter

Marine Licence

First Published: 06 November 2014 | Latest Update: 06 November 2014

New Marine Licence for Marine Aggregate Dredging – Area 228

On behalf of Volker Dredging Limited (VDL), this is to advise that a Marine Licence for marine aggregate dredging has recently been issued by the Marine Management Organisation (MMO) to allow continuation of dredging on Area 228 off Great Yarmouth.



It is anticipated that operations will commence on or shortly after 1st January 2015 and the whole of the licence area will be available for dredging. The duration of the Licence is 15 years.

As required by the Fisheries Code of Practice, Masters of Dredging vessels will call up on VHF 16 when approaching the dredging area at a range of 10nm (approximately 1 hour before operations are to commence) and will provide an estimated time of arrival on the area and position of operation. A VHF working channel will be established between the dredger and fishing vessel(s) if required.

Marine Licence Boundary

| Area 228 | | | |
|--|--|--|--|
| 52° 33.405'N 52° 32.670'N 52° 32.722'N 52° 31.716'N 52° 31.223'N | 01° 55.391'E 01° 58.472'E 01° 58.494'E 01° 58.854'E 01° 59.188'E 01° 55.391'E 01° 55.391'E | | |


For further information, please contact: Will Drake, Volker Dredging Ltd, Tel: 01227 829000 email: will.drake@brett.co.uk

Marine Licence

First Published: 06 November 2014 | Latest Update: 06 November 2014

New Marine Licence for Marine Aggregate Dredging – Area 498

On behalf of Britannia Aggregates Ltd and Volker Dredging Limited, this is to advise that a Marine Licence for marine aggregate dredging has recently been issued by the Marine Management Organisation (MMO) to allow dredging on Area 498 in the Outer Thames.



It is anticipated that operations could commence on or shortly after 1st December 2014 and the whole of the licence area will be available for dredging. The duration of the Licence is 15 years.

As required by the Fisheries Code of Practice, Masters of Dredging vessels will call up on VHF 16 when approaching the dredging area at a range of 10nm (approximately 1 hour before operations are to commence) and will provide an estimated time of arrival on the area and position of operation. A VHF working channel will be established between the dredger and fishing vessel(s) if required.

Marine Licence Boundary

| Area 498 | | | |
|----------|--------------|--------------|--|
| | 52° 03.276'N | 01° 54.909'E | |
| | 52° 02.943'N | 01° 55.925'E | |
| | 52° 01.093'N | 01° 56.908'E | |
| | 52° 01.159'N | 01° 54.725'E | |
| | 52° 03.276'N | 01° 54.909'E | |

For further information, please contact: Will Drake, Volker Dredging Ltd, Tel: 01227 829000 email: will.drake@brett.co.uk
Richard Fifield, Britannia Aggregates Ltd, Tel: 01474 351130 email: Richard.fifield@brett.co.uk







Offshore Marine Aggregates

Area 3

29 January 2015 | Issue 03

For 'live' Kingfisher updates of offshore activities follow <u>@KingfisherInfo</u> on Twitter

Marine Licence

First Published: 25 March 2014 | Latest Update: 25 March 2014

Renewed Marine Licence for Marine Aggregate Dredging – Area 508

On behalf of Britannia Aggregates Ltd Limited, this is to advise that a Marine Licence for marine aggregate dredging has recently been issued by the Marine Management Organisation (MMO) to allow continuation of dredging on Area 508 (formally Area 108/3).

E01

It is anticipated that operations will commence on or after 1st April 2014 within the coordinates listed below. The duration of the Licence is 15 years.

As required by the Fisheries Code of Practice, Masters of Dredging vessels will call up on VHF 16 when approaching the dredging area at a range of 10nm (approximately 1 hour before operations are to commence) and will provide an estimated time of arrival on the area and position of operation. A VHF working channel will be established between the dredger and fishing vessel(s) if required.

Marine Licence Boundary

| Area 508 | | | |
|-----------------------------|---|--|--|
| 51° 42.0280'N 01° 39.5540'E | 51° 45.0275'N 01° 37.9610'E 51° 45.6580'N 01° 38.3890'E 51° 45.0340'N 01° 39.5440'E | | |

For further information, please contact: Richard Fifield, Britannia Aggregates Ltd, Tel: 01474 351130 email: Richard.fifield@brett.co.uk

Marine Licence

First Published: 01 July 2014 | Latest Update: 01 July 2014

Marine Licence for Marine Aggregate Dredging – Areas 511,512 and 513

On behalf of CEMEX UK Marine Limited this notice is to advise that, subject to a Marine Licence for marine aggregate dredging being issued by the Marine Management Organisation (MMO) dredging will commence on Areas 511, 512 and 513. The areas are dredged at present under Marine Licences for Areas 251, 319 and 360.



513/2

It is anticipated that operations will commence under the new Marine Licence in week commencing 23rd June 2014, subject to the issue of the Marine Licence.

As required by the Fisheries Code of Practice, Masters of Dredging vessels will call up on VHF Channel 16 when approaching the dredging area at a range of 10 nm (approximately 1 hour before operations are to commence) and will provide an estimated time of arrival on the area and position of operation. A VHF working channel will be established between the dredger and fishing vessel(s) if required.

Marine Licence Boundaries

| Area 511 | Area 512 | Area 513/1 | Area : |
|---------------------------|---------------------------|---------------------------|--------------|
| 52° 33.752'N 01° 51.466'E | 52° 31.339'N 01° 56.284'E | 52° 33.723'N 02° 00.790'E | 52° 31.886'N |
| 52° 33.770'N 01° 52.145'E | 52° 31.730'N 01° 59.322'E | 52° 34.076'N 02° 02.185'E | 52° 31.923'N |
| 52° 33.240'N 01° 53.169'E | 52° 30.080'N 01° 59.582'E | 52° 33.407'N 02° 03.207'E | 52° 32.117'N |
| 52° 31.170'N 01° 53.290'E | 52° 29.237'N 01° 59.536'E | 52° 31.923'N 02° 00.790'E | 52° 31.423'N |

Area 513/2
52° 31.886°N 02° 00.509°E
52° 31.923°N 02° 00.790°E
52° 32.117°N 02° 03.614°E
52° 31.423°N 02° 03.090°E
52° 29.523°N 02° 03.390°E
52° 29.484°N 02° 03.279°E
52° 30.789°N 02° 01.362°E 52° 28.330'N 02° 00.103'E 52° 27.554'N 01° 57.971'E 52° 30.179'N 01° 56.532'E 52° 30.545'N 01° 55.903'E 52° 31.223'N 01° 55.391'E 52° 30.015'N 01° 54.885'E 52° 28.577'N 01° 53.932'E 52° 28.574'N 01° 51.491'E 52° 31.123'N 01° 51.491'E

For further information, please contact: Sam Bevan, CEMEX UK Marine Ltd, Tel: +44(0)23 80720215 email: samatha.bevan@cemex.com